Westport Light State Park



October 8, 2019- Community Meeting



Today's Agenda

- Sign-in
- Introductions
- State Parks
 - Brief History
 - Recreation Concession Area (RCA's)
 - Partnership/Master Plan
- Westport Golf, LLC Concept
- Sticky Note Process
- Adjourn



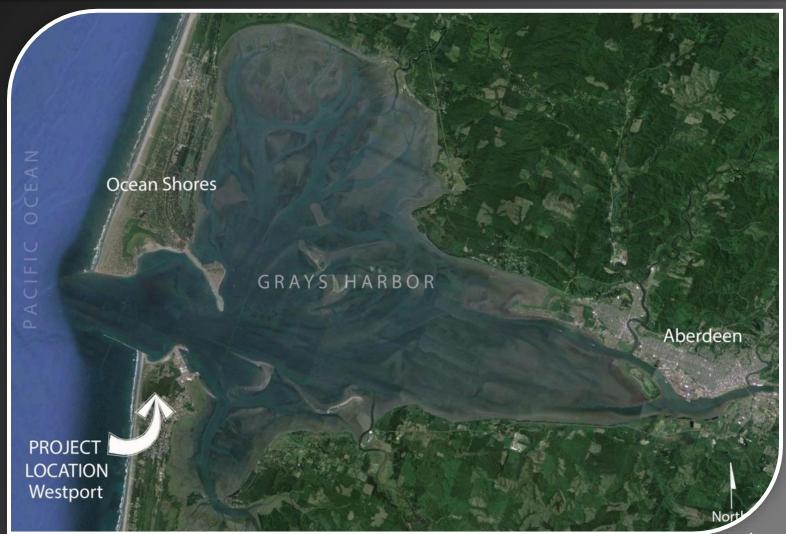


Objective

- Background information about park
- Recreation Concession Areas (RCA) Program
- Conceptual proposal- Westport Golf, LLC.
- We want to hear from you
 - Suggestions
 - Weigh in
 - Better understand what the community would like to see

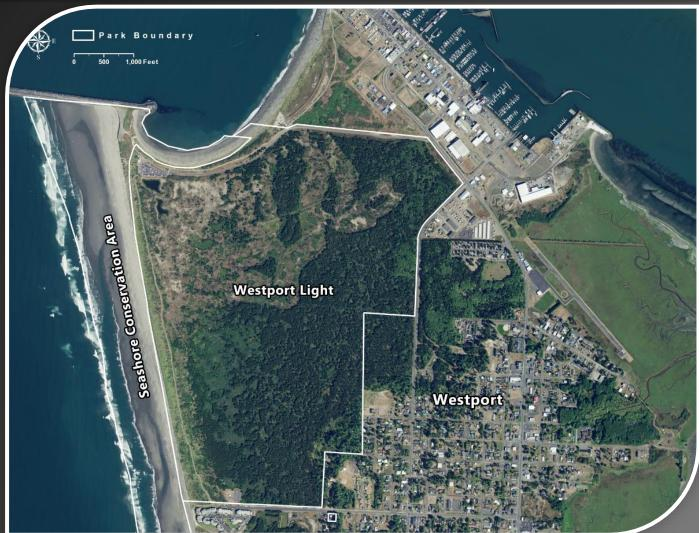


Location





Westport Light State Park

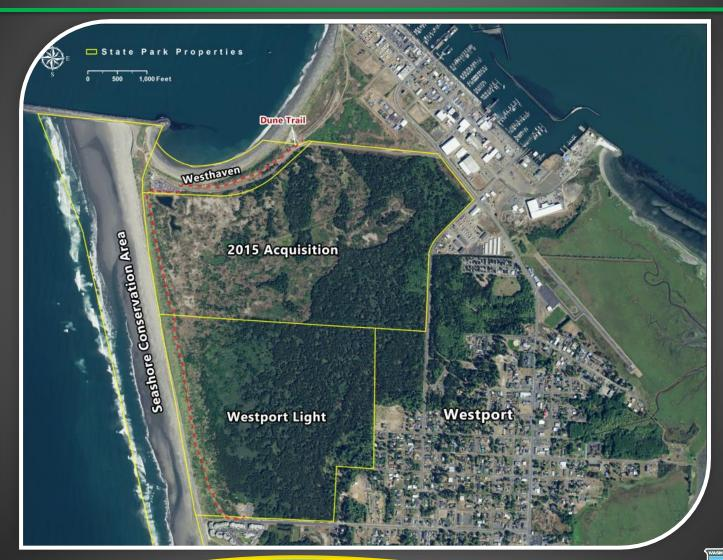


Park History





Park History



Friends Groups



2018 Friends Group Conference, Cama Beach State Park

- Over 20 formal Friend Groups statewide
- Non-profit organizations
- Hold park events
- Coordinate volunteers for projects
- Encourage community interest
- Area groups include:
 - Friends of Sacajawea
 - Friends of Mount Spokane
 - RiversideFoundation








Westport Light State Park

- 603-acre mostly undeveloped park
- Offers 1.3 mile ADA compliant dune trail
- 2 Parking lots
- 2 Comfort stations



Recreation Concession Areas (RCA's)

- 2013-TransformationStrategy
- 2014 Consultant report on underutilized lands in system
- 2015- Updates to our Real Estate Policy





Recreation Concession Areas (RCA's)

2016Commission approved 4 sites for RCA purposes

- Westport Light
- Fort Flagler
- Squilchuck
- Millersylvania





Recreation Concession Area

- Public meeting March 2016
 - What we heard:
 - Concerns with competing with local businesses
 - Concern re: wetlands impacts
 - Community supports economic development
- Sept. 2016- 34 acres approved
 - RV campgrounds
 - Groupings of vacation cottages
 - Food services





Recreation Concession Areas



August 2017- Non-Responsive Bids

Revised/Advertised in November 2017

- 1. Reid Development Group, LLC.
- 2. City of Westport

2019- Westport Golf, LLC. approached State Parks

Request for Qualifications



Master Plan

- What does this park want to be when it grows up?
 - Camping
 - Interpretive opportunities-tribal history
 - Environmental education
 - Trails
 - Playground
 - Scottish links golf course
 - Enhance or support City amenities



Westport Opportunities



Grays Harbor Lighthouse





Dedication of the lighthouse was on June 30, 1898

107 feet tall, tallest lighthouse in Washington State

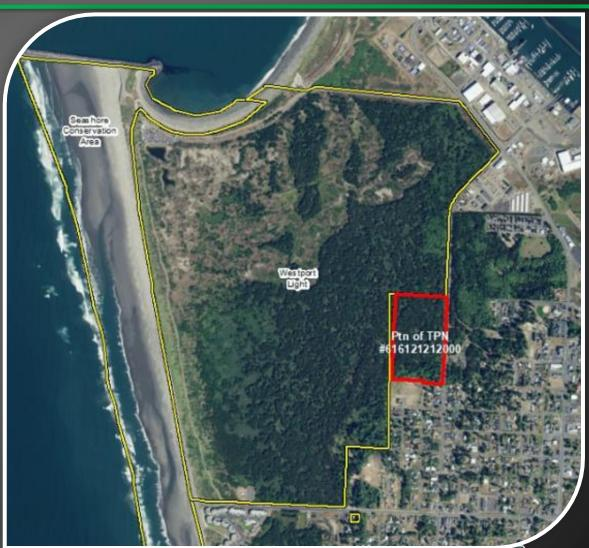


State Parks and City of Westport Partnership

MOU

- Approx. 37 acres
- Master Plan







Let Us know

- Write down your comments, ideas, concerns and questions
 - Sticky note
 - Comment box
 - Tell a staff person and we'll write it down
- One comment per sticky note please
- Reconvene





Next Steps

Enter into a Memorandum of Agreement (MOA) with Westport Golf, LLC.

Master Planning Process
Environmental Review
Public Process



Adjourn

 Email additional comments to Laura Moxham, Parks Planner, at laura.moxham@parks.wa.gov



WASHINGTON



EMBRACE YOUR I A TURE